COUNCIL BUSINESS MEETING

Update on the North South Corridor Study

City Council June 2, 2020

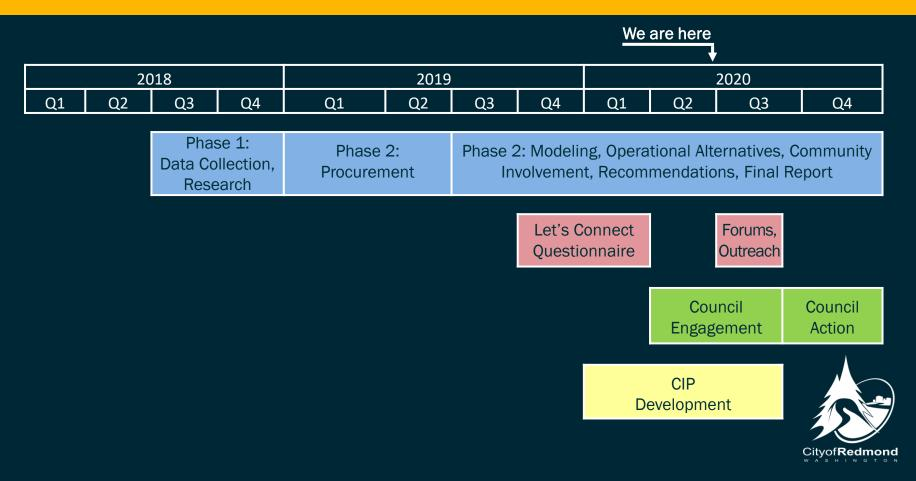


Prepare Topic for June 23 Study Session

- Review schedule
- Provide project overview
- Outline next steps
- Identify additional Study Session topics



SCHEDULE



PROJECT PURPOSE

1) Analyze City's primary north-south transportation corridors

 Identify projects that improve access, safety and mobility in, to, and through these corridors





STUDY AREA


Willows Rd NE
 Red-Wood Rd NE
 166th/172nd
 Ave NE
 132nd Ave NE
 S) Avondale Rd NE



Map of Study Corridors

GOALS

- 1) Identify potential near- and long-term projects
- 2) Formulate criteria to evaluate projects
- 3) Lead community outreach and involvement
- 4) Collaborate with WSDOT, King County, & neighboring communities



Segment of Willows Road Corridor South of 116th St



PROGRESS TO DATE

1) Gathered community feedback on desired outcomes 455 responses to Let's Connect Questionnaire

- Predictable travel with reliable travel times
- Improved transit service

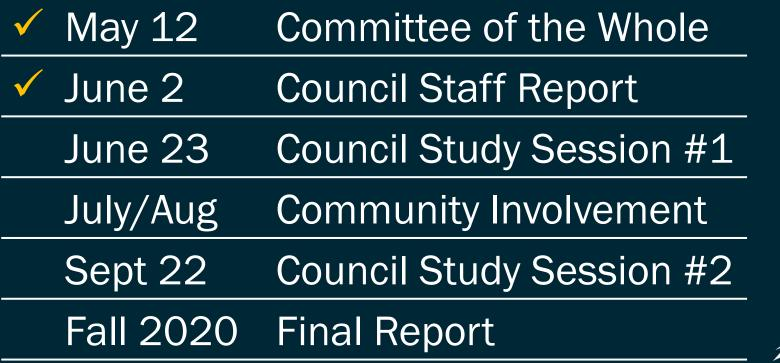
2) Assessed baseline environmental conditions

3) Conducted technical evaluation of project sets by corridor and by timeframe for implementation

-	

4) Developed plan for Council engagement and Community involvement







1) Project overview

- 2) Results of Let's Connect questionnaire
- 3) Project evaluation framework and results
- 4) Community involvement plan

What other topics or questions do you have?





Questions?

Tam Kutzmark, Senior Planner <u>tkutzmark@redmond.gov</u> 425.556.2870

Max Miller, Transportation Engineer <u>mmiller@redmond.gov</u> 425.556.2498

